



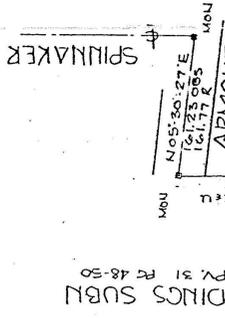
PREPARED FOR:  
ALVERA BERICIC  
32506 WALKER RD  
AVON LAKE, OH

PREPARED BY:  
HAPONEK AND ASSOC.  
ENGINEERS & SURVEYORS  
N. RIDGECVILLE, OH

**SURVEY**  
OF PART OF  
**ORIGINAL AVON TWP. SECTION 19**  
CITY OF AVON LAKE COUNTY OF LORAIN  
STATE OF OHIO



DATE: MAY, 1989  
SCALE: 1" = 100'



LANDINGS #4  
PV 33 PG. 60-62

LANDINGS #5  
PV 34 PG. 30-32

AVON CENTER EST. NO. 1  
PV 12 PG. 19  
O.L. 18  
N 02° 12' 44" W 268.87' ±

BEIDEN PARK SUBN  
PV 12 PG. 6-9

AVON VINEYARD  
PV 11 PG. 34

1400.70 R.F.U. TO COR.

O.L. 19

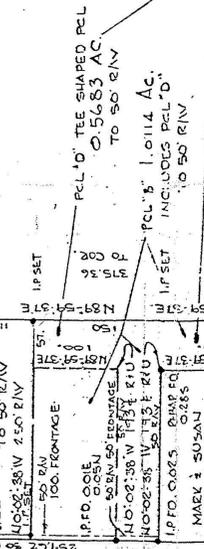
238.74

787.64

19.06

107.47

50.36' 0.85



WALKER RD

R/W PCL 86' 0.1422 AC

51.3878 ACRES TO 50' R/W

H 89° 46' 41" E 915.05

AVON POINT  
PV 7 PG. 16

EAST LINE OF ALVIRA LA FOREGIA 1045/265

N 0° 08' 36" W 2448.64

2437.40

010.43 R/W

243.4' R/W

127.24 FRONTAGE

50' R/W R.F.U.

171.24 FRONTAGE

193.2 R/W

117.53' 0.85

200.87' C

210.87' C

220.87' C

230.87' C

240.87' C

250.87' C

260.87' C

270.87' C

280.87' C

290.87' C

#18706  
APPROVED  
LORAIN CO.  
MAP DEPT.  
DATE 11-15-89  
PAGE 4-00-010  
BY CAROLYN FRANCIS  
VOID AFTER #18706

GREEN POINTE SUBN 3  
PV 35 PG. 58

GREEN POINTE SUBN 6  
PV 37 PG. 35



JAYCOX RD

PLANNING COMMISSION MEETING