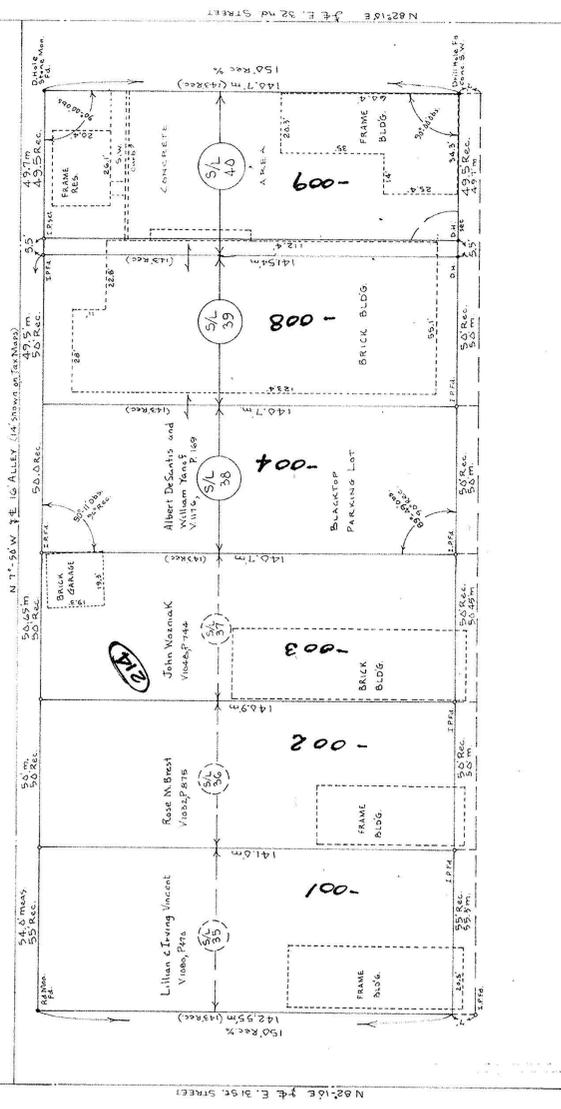


#11558
 APPROVED
 LORAIN CO.
 MAP DEPT.
 DATE 4/20/76
 PAGE 2 of 003 3
 BY [Signature]
 VOID AFTER 1/558

MAP OF SURVEY OF SUBLOTS
 NO. 38, 39, AND 40 VINCENT'S
 SUBDIVISION, A.L. NO. 3, TRACT 1
 BLACK RIVER TOWNSHIP,
 CITY OF LORAIN, OHIO
 March 25, 1976



APPROVED BY [Signature]
 [Signature]
 APPROVE

Surveyed by: Charles P. Wanda, Reg. Surveyor No. 5023

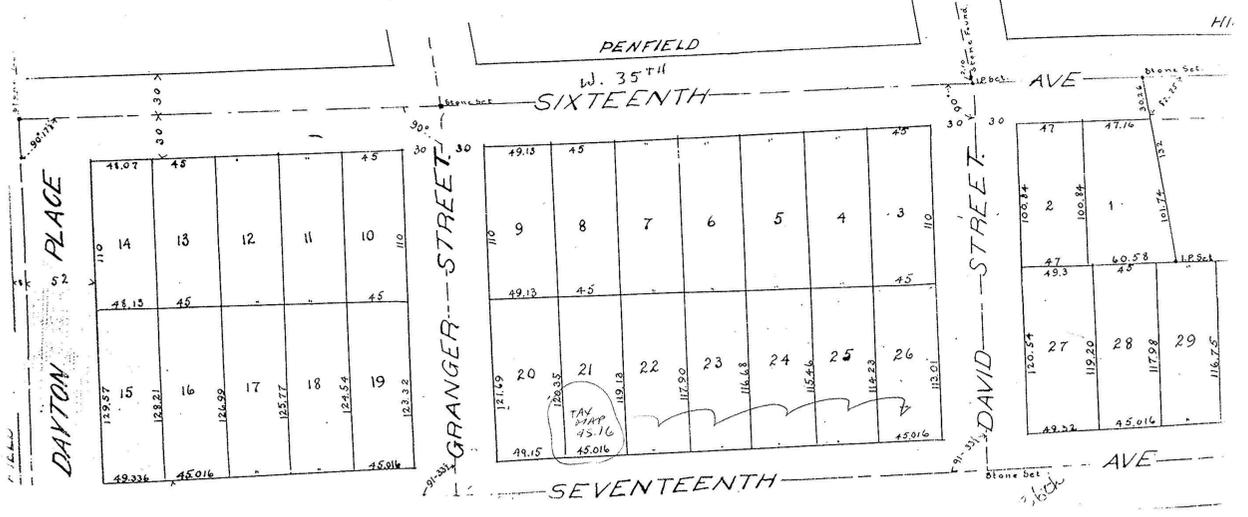
11558

02-01-003-214-001 thru-004, 008, 009

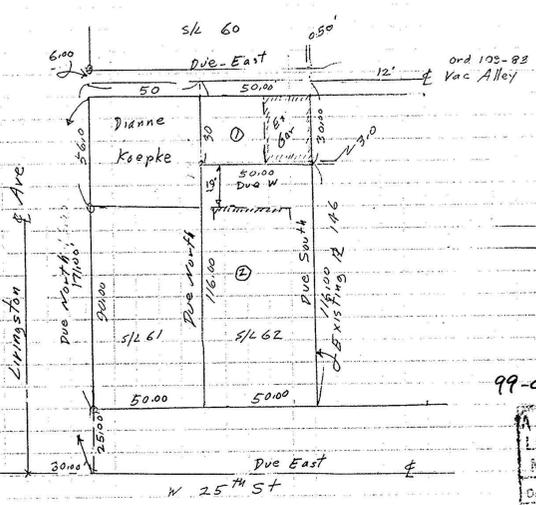
02-01-003-241-022
 Doc. No 970482818
 FILED 8/8/97
 No 46279

plat 7/57
 #22267 X
 1st of 20103-5

W.E. CLARA E. FOOTE ADDITION
 TO THE CITY OF LORAIN, OHIO



02-01-003-180-012
 2-01-003-H



99-00257
 APPROVED
 LORAIN CO.
 MAP DEPT.
 DATE 11-5-79
 BY D. HOLLAND
 99-00257

PPM 0201003180 012
 1500 sq ft 0.0344 Ac
 5800 sq ft 0.1331 Ac
 Richard A & Sherry Piscione
 OR 565 Pg 431

Survey of a split of
 subplot 62
 Brass Company Addition
 P. Vol 4 Pg 35
 Original Black River Township
 Tract 1, original Lot 3
 City of Lorain, Lorain County
 Scale 1"=40' Sept 1999

JOHN POZYWAK
 5292
 REGISTERED SURVEYOR