SO.MURRAY RIDGE CEMETERY

LORAIN CO. CARLISLE TWP.

OFFICIAL PROJECT NOS.465-42-3-467 AND 665-42-3-232

2.55 ACRES

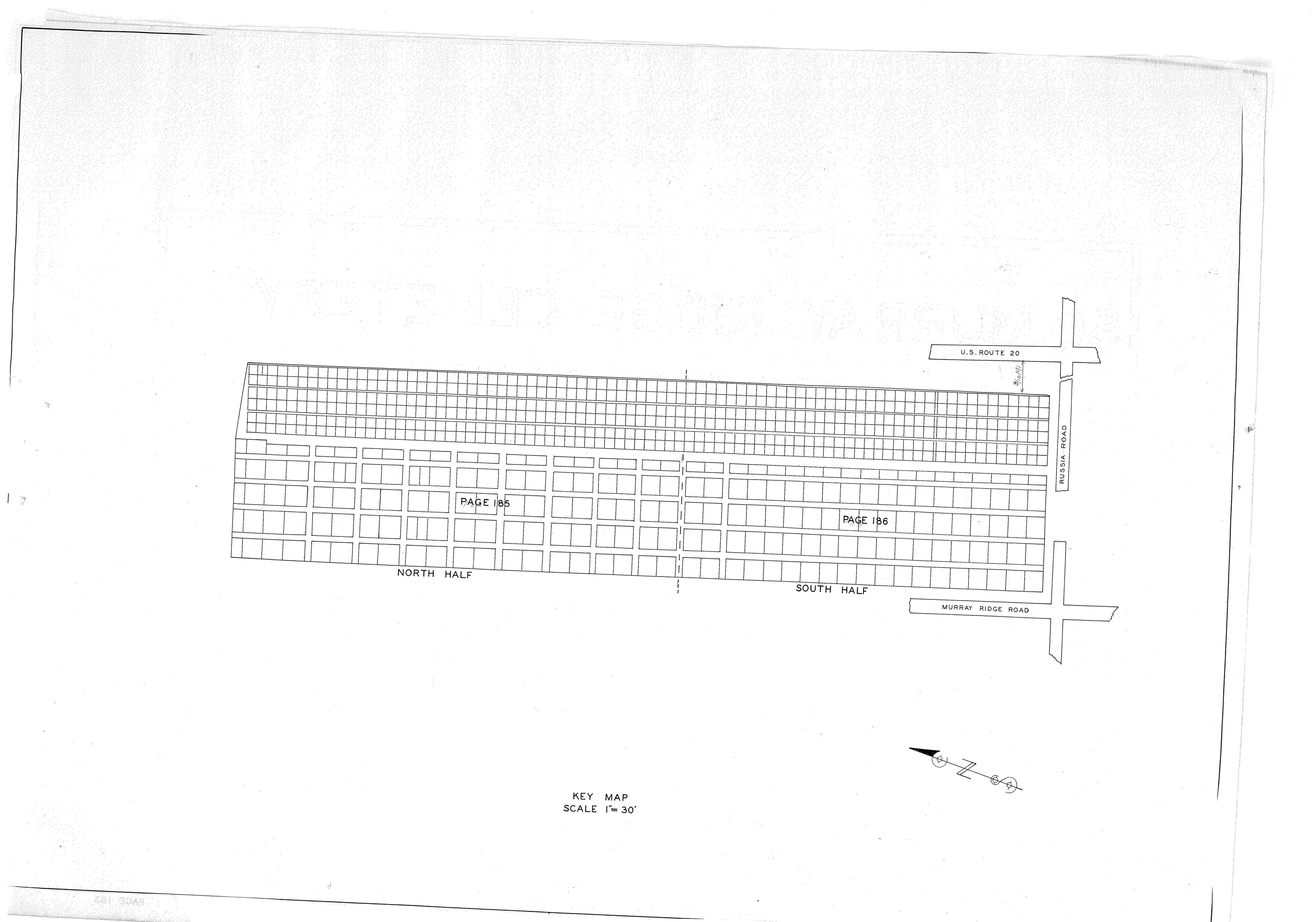
4 PAGES

LEGEND

- (10) WAR OF 1812
- (19) CIVIL WAR
- (25) SPANISH-AMERICAN WAR
- (31) WORLD WAR

HISIORY

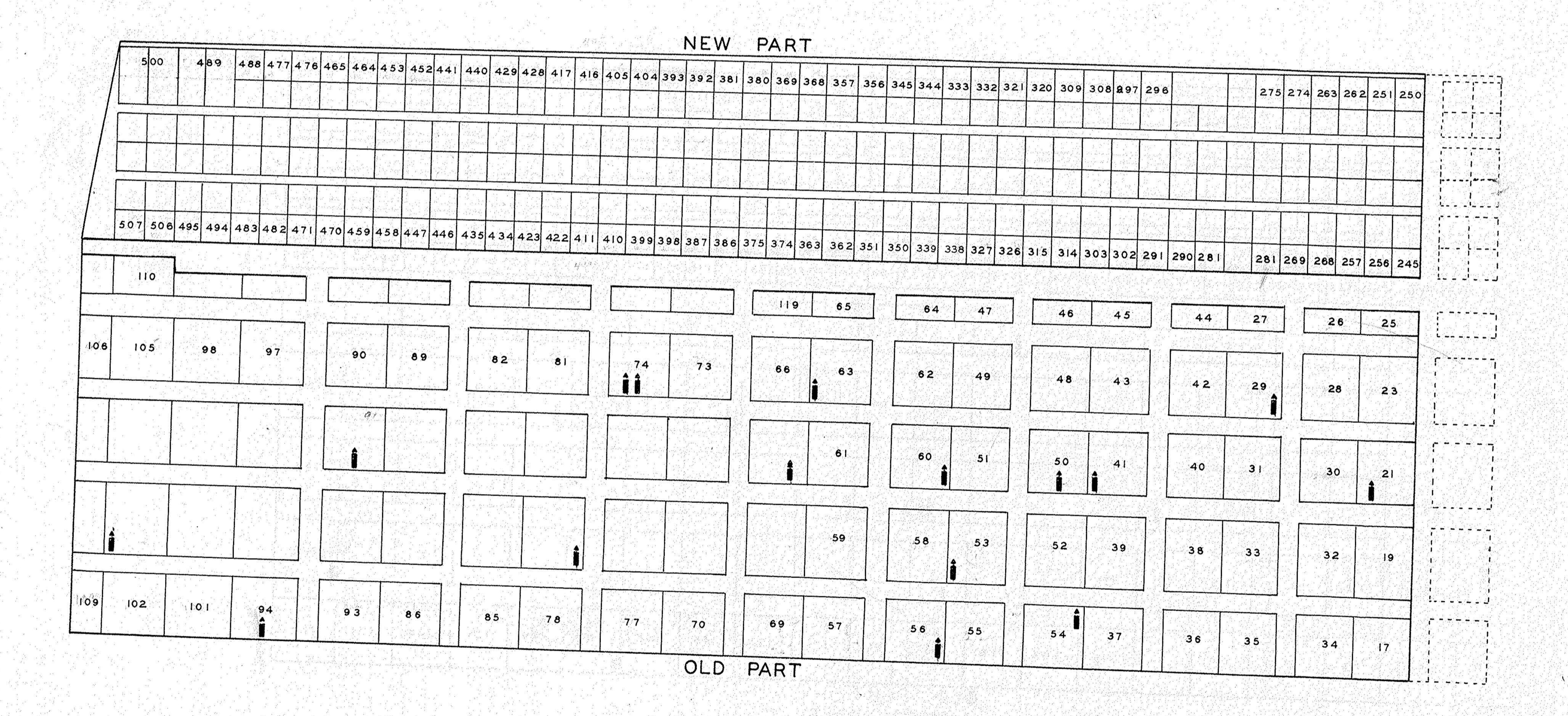
• •



SO. MURRAY RIDGE PAGE 184

OLD PAR

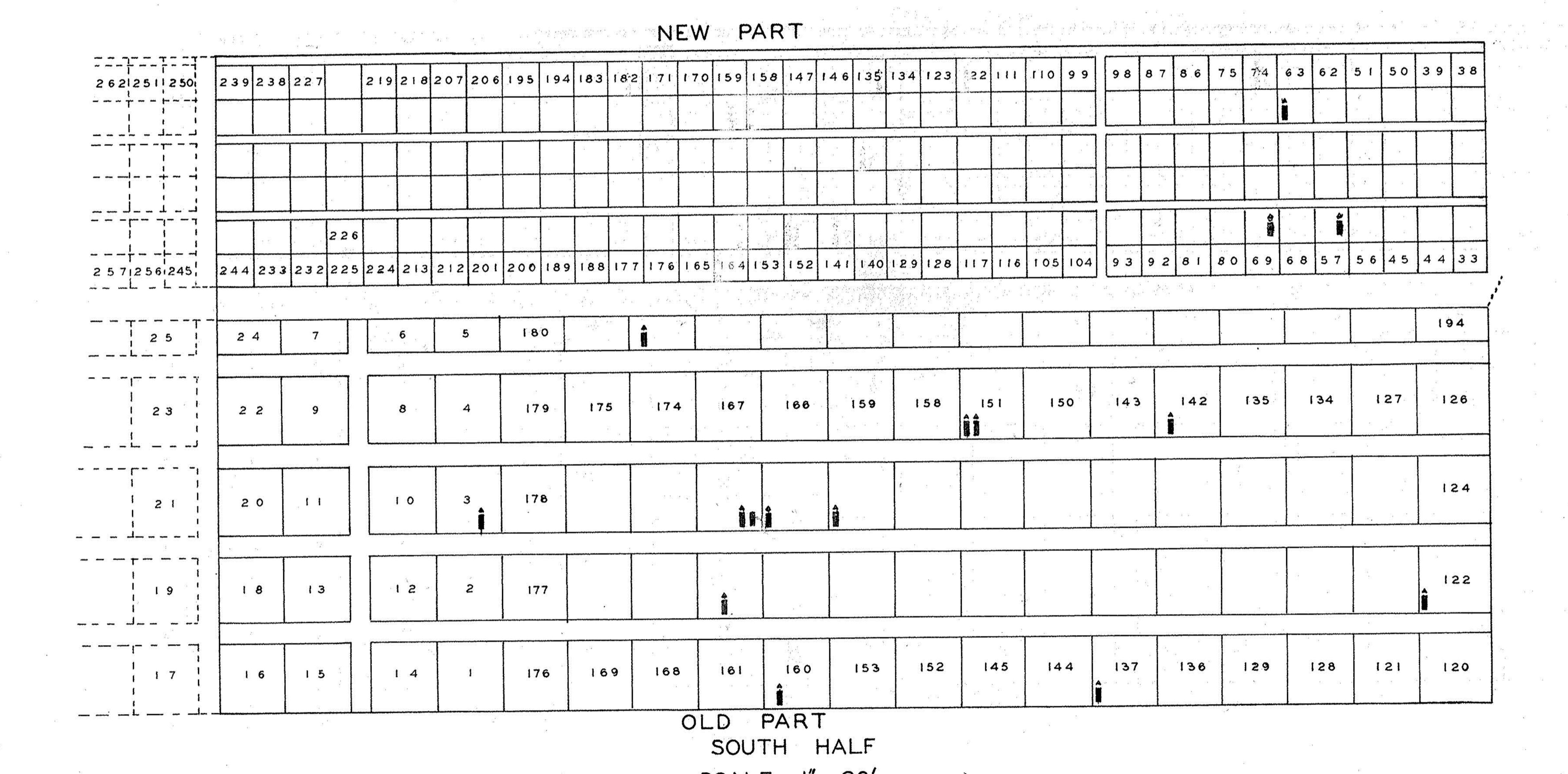
NAME	LOT	GRAVE	WAR
AKERLY CORP. GEO. B	74	2	196-0
BAKER GEO. B	74	3	196
BOUGHTON LUCIUS A	67	4	194
GAULT WM. G	29	5	196
GIBBS HENRY M	103		314
HAVERSTICK ELMER J	54	lo	25
HERRICK SGT. EDGAR	50	3	19:
LAMBERT FREDERICK J	$(\log I_{ij})^{T} (i,j)^{T}$	3	19
MANNING LEVI R	63		191
POWERS SOLOMON A	56	5	19
SCHRAMM JOHN	21	2	19
SHERWOOD THOMAS M	41	1	19 🛩
SIMMS JOSEPH	79	5	19
SQUIRES ALBERTE	91	3	194
SQUIRES AMASA SR.	60	5	19.
WELCH H S	53	P	19



NORTH HALF SCALE I"= 20' $\mathcal{Z} = \mathcal{Z} + \mathcal{Z} +$

BALKON G.H. 164 | 1916
BENNETT DAVID 137 | 1016
BUEHRING HENRY 122 | 1916
BUTLER JOHN L. 160 2 1016
CHILDS WILLIAM 157 | 1916
FRANCIS HENRY 151 2 1916
HALFORD HIRAM 142 2 1916
HERRICK NELSON 163 3 1916
HOLLIS J. T. 151 | 1916
SAILOR JACOB 182 2 1916
MOREHOUSE BENJ. F 165 5 1916
MOREHOUSE HORACE 165 4 1916
POWERS SAMUEL E 3 4 1916

NEW PART
BAINBRIDGE ROY 57 4 31
SMITH JOHN P 63 1 19
WEAVER WILLIAM 69 4 31



(a) Z (b) Z (c)